

Legend

- STUDY LIMITS
- EXISTING ROW
- COMMON NOISE ENVIRONMENT (CNE)
- NOISE RECEPTORS (R#)
- COMMUNITY RESOURCES
- FOREST PRESERVES AND PARKS
- OSLAD/LAWCON/OLT PROPERTIES
- MILLBURN HISTORIC DISTRICT
- HISTORIC STRUCTURES/RESOURCES
- LIKELY RESIDENTIAL RELOCATION
- MAPPED ADID WETLANDS
- WETLANDS
- UNVEGETATED WATERS
- 100 YEAR FLOODPLAIN
- FLOODWAY
- MUNICIPAL BOUNDARY

NOTE:

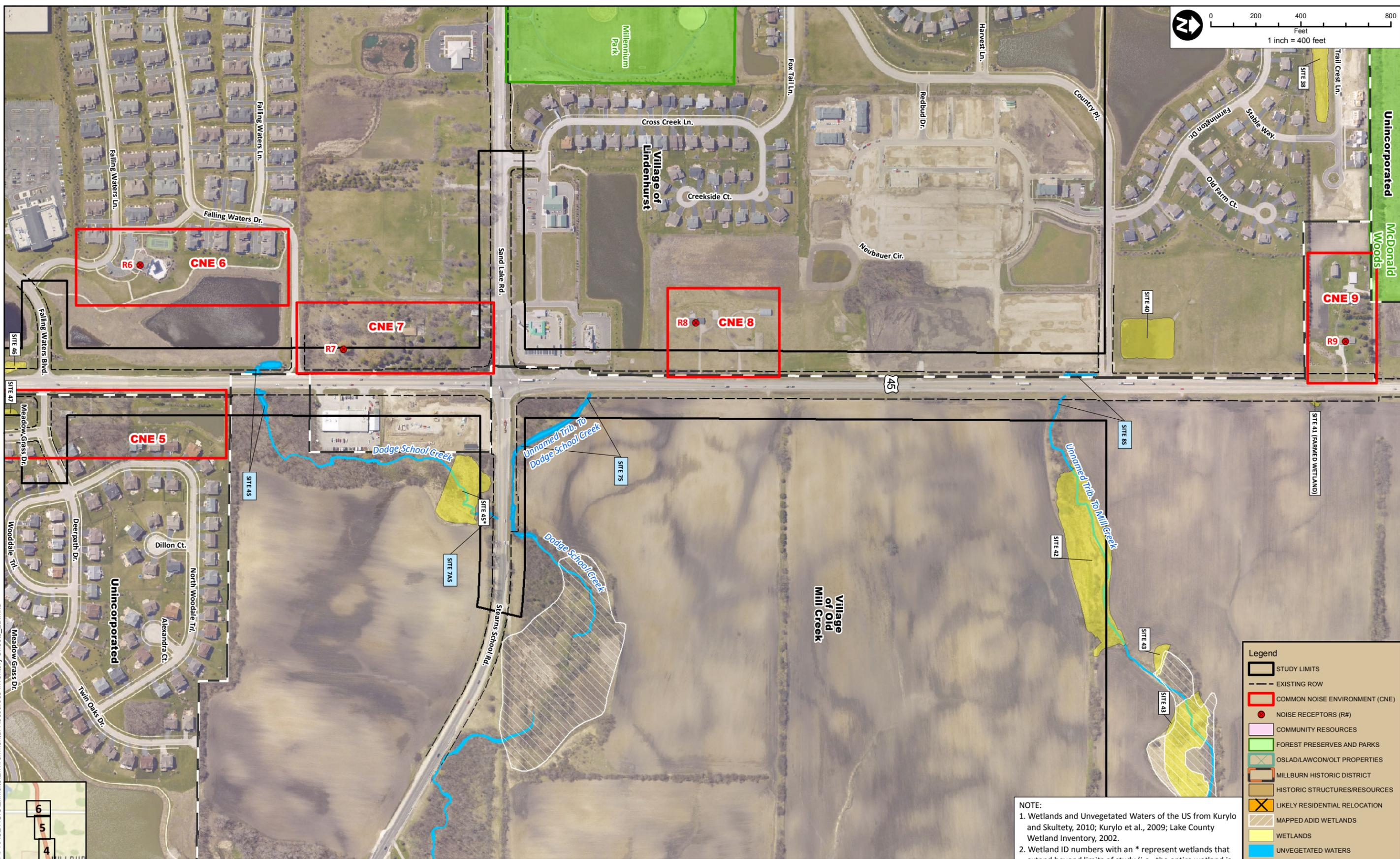
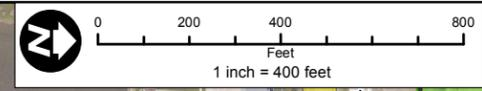
1. Wetlands and Unvegetated Waters of the US from Kurylo and Skultety, 2010; Kurylo et al., 2009; Lake County Wetland Inventory, 2002.
2. Wetland ID numbers with an * represent wetlands that extend beyond limits of study (i.e., the entire wetland is not shown).
3. Non-wetland ponds identified by INHS and/or located near the project corridor are labeled. Existing excavated storm water detention facilities are not labeled.
4. OSLAD = Open Space Lands Acquisition and Development
LAWCON = Land and Water Conservation
OLT = Open Land Trust

Path: N:\LCDOT\080677\PHASE 1\GIS\Exhibits\Environmental Resources Inventory Sheets_2B.mxd



Illinois Department of Transportation
201 West Center Court
Schaumburg, IL 60196

ENVIRONMENTAL RESOURCES MAP



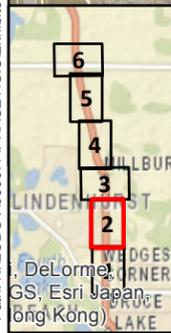
Legend

- STUDY LIMITS
- EXISTING ROW
- COMMON NOISE ENVIRONMENT (CNE)
- NOISE RECEPTORS (R#)
- COMMUNITY RESOURCES
- FOREST PRESERVES AND PARKS
- OSLAD/LAWCON/OLT PROPERTIES
- MILLBURN HISTORIC DISTRICT
- HISTORIC STRUCTURES/RESOURCES
- LIKELY RESIDENTIAL RELOCATION
- MAPPED ADID WETLANDS
- WETLANDS
- UNVEGETATED WATERS
- 100 YEAR FLOODPLAIN
- FLOODWAY
- MUNICIPAL BOUNDARY

NOTE:

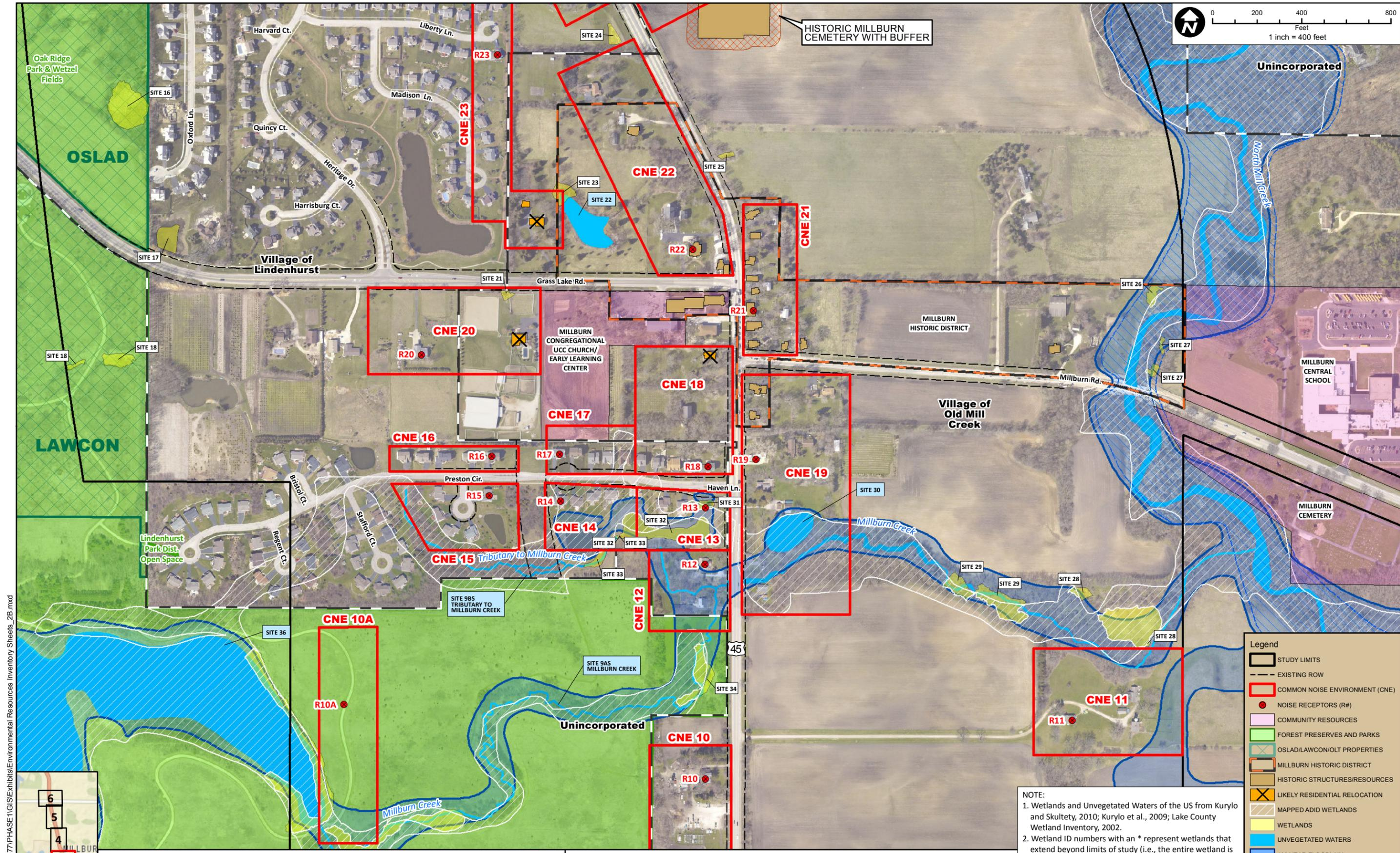
1. Wetlands and Unvegetated Waters of the US from Kurylo and Skultety, 2010; Kurylo et al., 2009; Lake County Wetland Inventory, 2002.
2. Wetland ID numbers with an * represent wetlands that extend beyond limits of study (i.e., the entire wetland is not shown).
3. Non-wetland ponds identified by INHS and/or located near the project corridor are labeled. Existing excavated storm water detention facilities are not labeled.
4. OSLAD = Open Space Lands Acquisition and Development
LAWCON = Land and Water Conservation
OLT = Open Land Trust

Path: N:\LCDTOT080677\PHASE1\GIS\Exhibits\Environmental Resources Inventory Sheets_2B.mxd

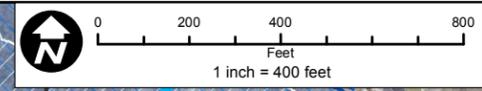


Illinois Department of Transportation
201 West Center Court
Schaumburg, IL 60196

ENVIRONMENTAL RESOURCES MAP



Path: N:\LCDOT\080677\PHASE 1\GIS\Exhibits\Environmental Resources Inventory Sheets_2B.mxd



Legend	
	STUDY LIMITS
	EXISTING ROW
	COMMON NOISE ENVIRONMENT (CNE)
	NOISE RECEPTORS (R#)
	COMMUNITY RESOURCES
	FOREST PRESERVES AND PARKS
	OSLAD/LAWCON/OLT PROPERTIES
	MILLBURN HISTORIC DISTRICT
	HISTORIC STRUCTURES/RESOURCES
	LIKELY RESIDENTIAL RELOCATION
	MAPPED ADID WETLANDS
	WETLANDS
	UNVEGETATED WATERS
	100 YEAR FLOODPLAIN
	FLOODWAY
	MUNICIPAL BOUNDARY

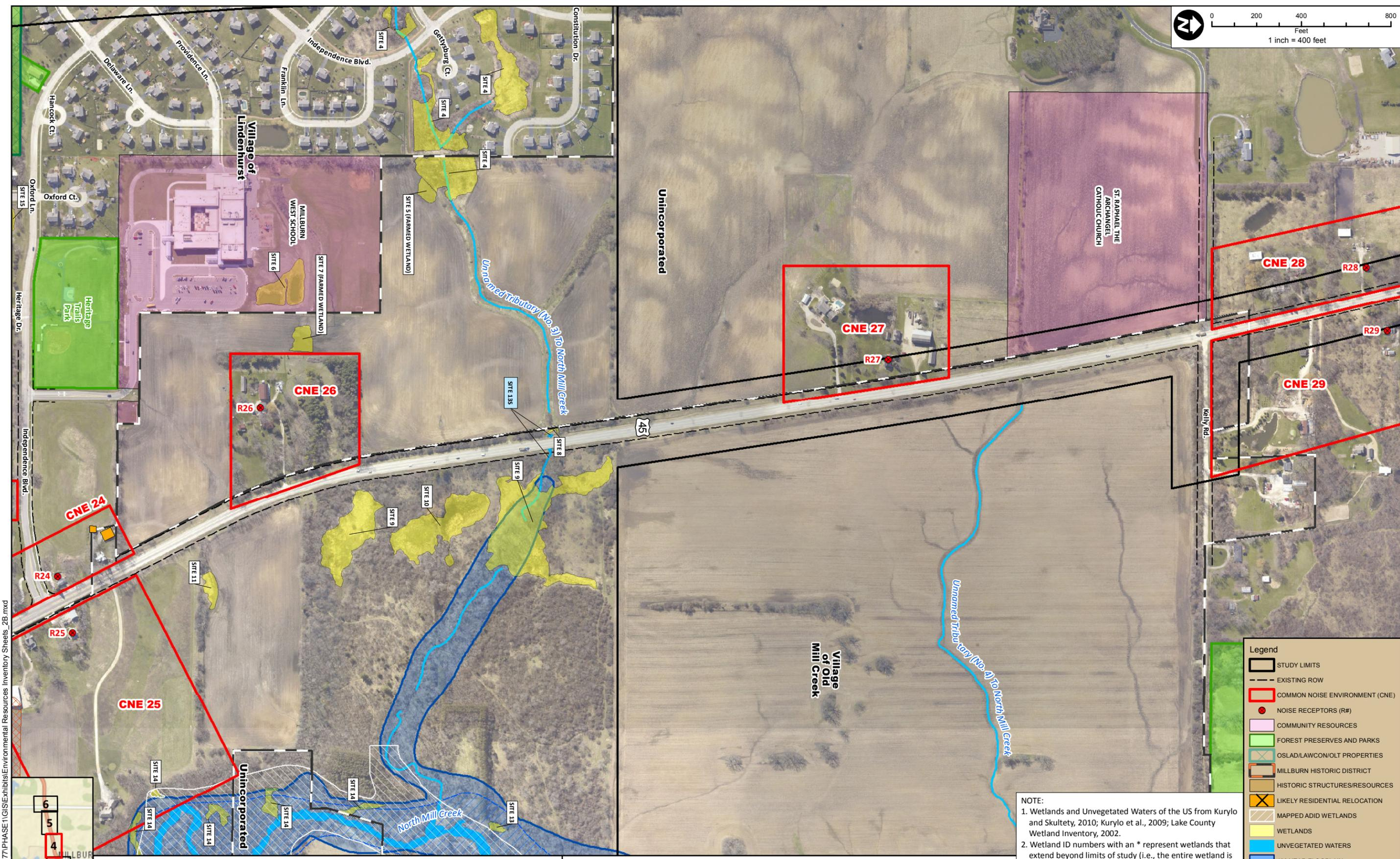
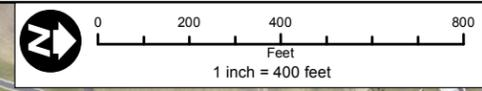
NOTE:

1. Wetlands and Unvegetated Waters of the US from Kurylo and Skultety, 2010; Kurylo et al., 2009; Lake County Wetland Inventory, 2002.
2. Wetland ID numbers with an * represent wetlands that extend beyond limits of study (i.e., the entire wetland is not shown).
3. Non-wetland ponds identified by INHS and/or located near the project corridor are labeled. Existing excavated storm water detention facilities are not labeled.
4. OSLAD = Open Space Lands Acquisition and Development
LAWCON = Land and Water Conservation
OLT = Open Land Trust



Illinois Department of Transportation
201 West Center Court
Schaumburg, IL 60196

ENVIRONMENTAL RESOURCES MAP



Path: N:\LCDTOT080677\PHASE1\GIS\Exhibits\Environmental Resources Inventory Sheets_2B.mxd



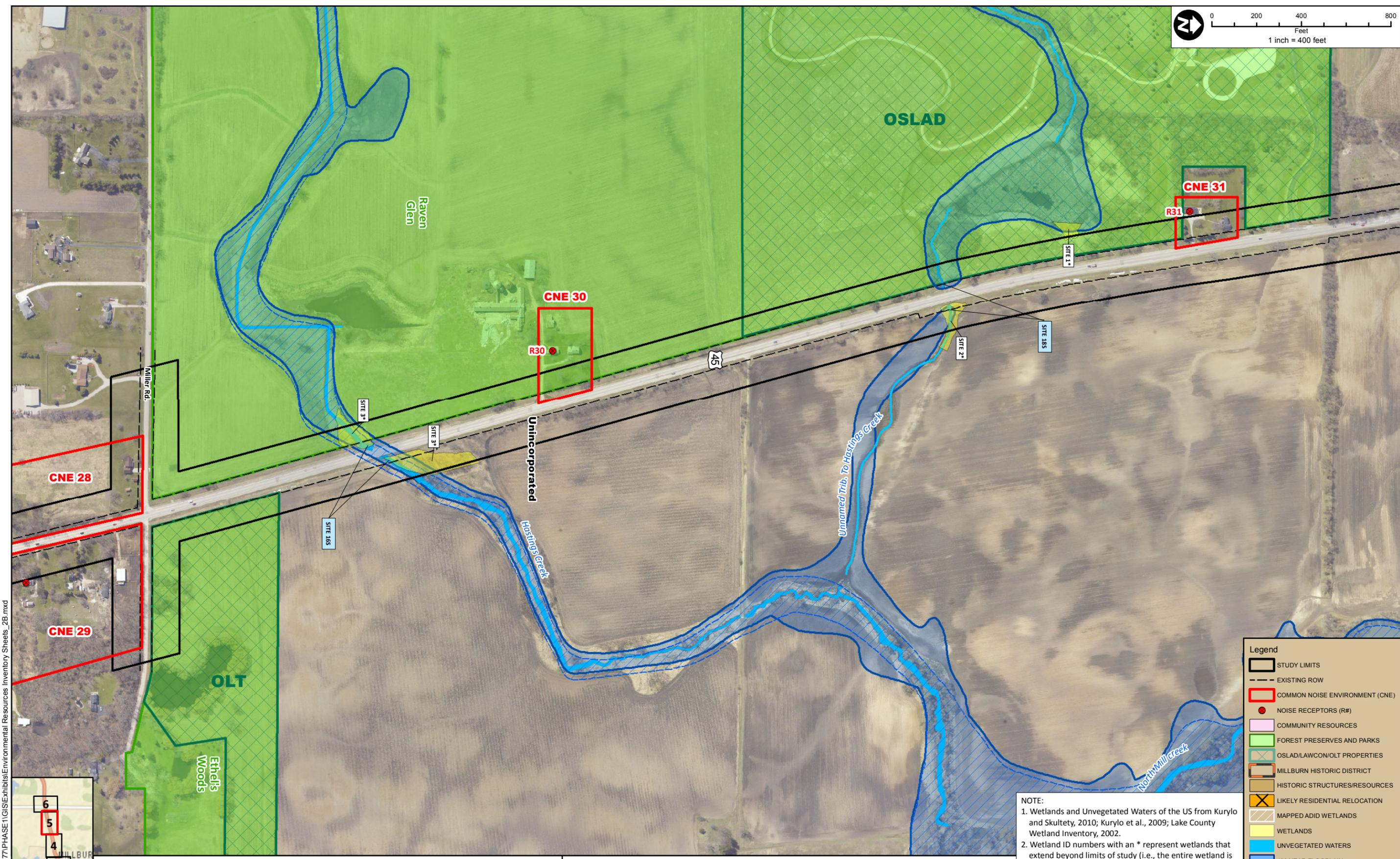
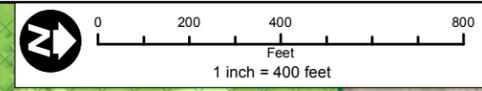
Illinois Department of Transportation
 201 West Center Court
 Schaumburg, IL 60196

ENVIRONMENTAL RESOURCES MAP

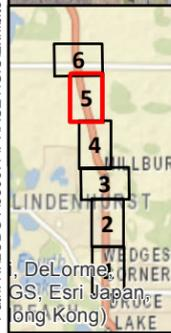
NOTE:

1. Wetlands and Unvegetated Waters of the US from Kurylo and Skultety, 2010; Kurylo et al., 2009; Lake County Wetland Inventory, 2002.
2. Wetland ID numbers with an * represent wetlands that extend beyond limits of study (i.e., the entire wetland is not shown).
3. Non-wetland ponds identified by INHS and/or located near the project corridor are labeled. Existing excavated storm water detention facilities are not labeled.
4. OS/LAD = Open Space Lands Acquisition and Development
 LAWCON = Land and Water Conservation
 OLT = Open Land Trust

Legend	
	STUDY LIMITS
	EXISTING ROW
	COMMON NOISE ENVIRONMENT (CNE)
	NOISE RECEPTORS (R#)
	COMMUNITY RESOURCES
	FOREST PRESERVES AND PARKS
	OSLAD/LAWCON/OLT PROPERTIES
	MILLBURN HISTORIC DISTRICT
	HISTORIC STRUCTURES/RESOURCES
	LIKELY RESIDENTIAL RELOCATION
	MAPPED ADID WETLANDS
	WETLANDS
	UNVEGETATED WATERS
	100 YEAR FLOODPLAIN
	FLOODWAY
	MUNICIPAL BOUNDARY



Path: N:\LCDOT\080677\PHASE1\GIS\Exhibits\Environmental Resources Inventory Sheets_2B.mxd



Illinois Department of Transportation
 201 West Center Court
 Schaumburg, IL 60196

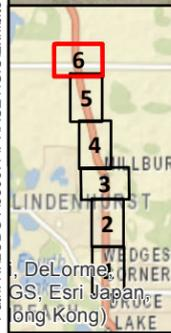
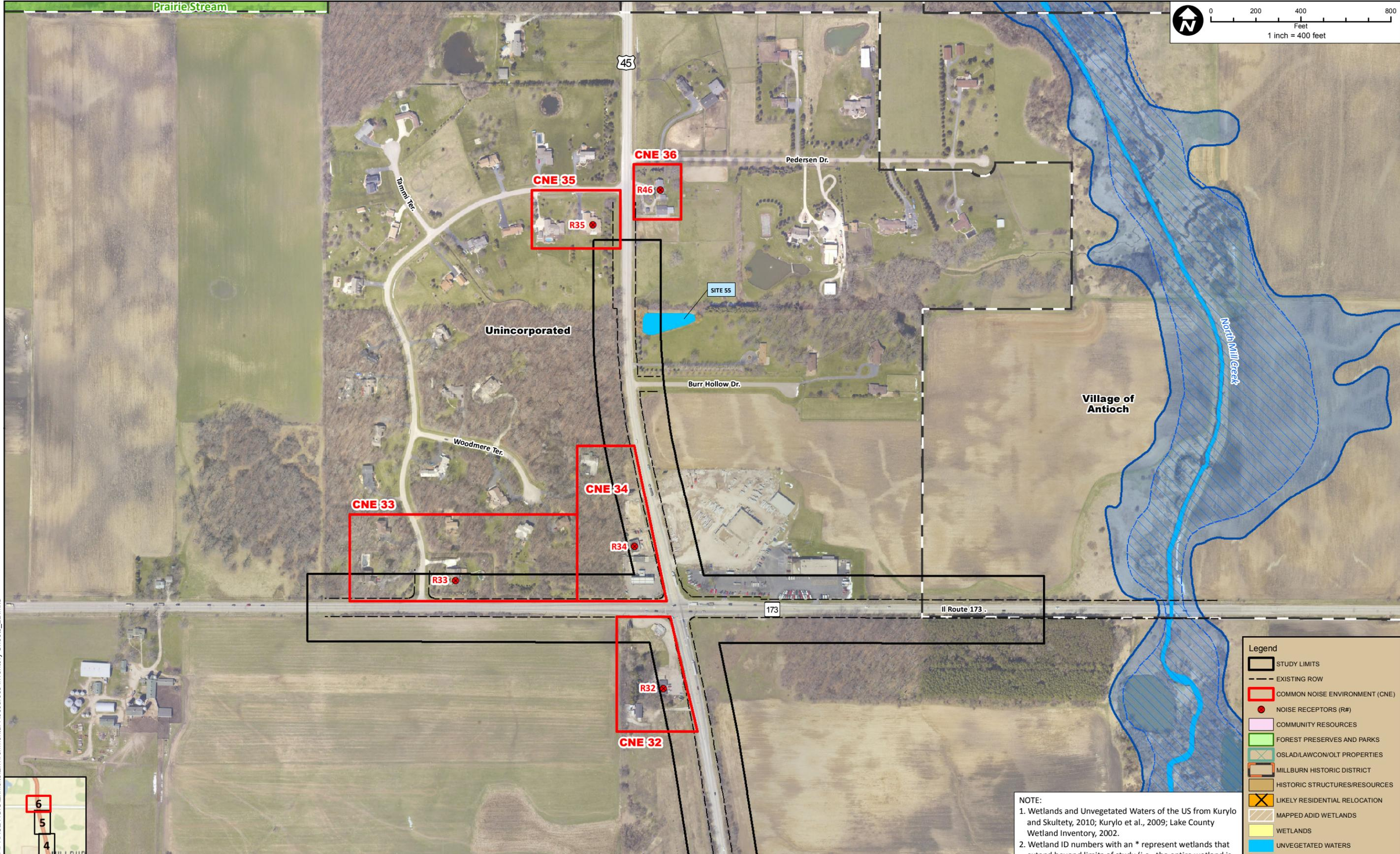
ENVIRONMENTAL RESOURCES MAP

NOTE:

1. Wetlands and Unvegetated Waters of the US from Kurylo and Skultety, 2010; Kurylo et al., 2009; Lake County Wetland Inventory, 2002.
2. Wetland ID numbers with an * represent wetlands that extend beyond limits of study (i.e., the entire wetland is not shown).
3. Non-wetland ponds identified by INHS and/or located near the project corridor are labeled. Existing excavated storm water detention facilities are not labeled.
4. OSLAD = Open Space Lands Acquisition and Development
 LAWCON = Land and Water Conservation
 OLT = Open Land Trust

Legend	
	STUDY LIMITS
	EXISTING ROW
	COMMON NOISE ENVIRONMENT (CNE)
	NOISE RECEPTORS (R#)
	COMMUNITY RESOURCES
	FOREST PRESERVES AND PARKS
	OSLAD/LAWCON/OLT PROPERTIES
	MILLBURN HISTORIC DISTRICT
	HISTORIC STRUCTURES/RESOURCES
	LIKELY RESIDENTIAL RELOCATION
	MAPPED ADID WETLANDS
	WETLANDS
	UNVEGETATED WATERS
	100 YEAR FLOODPLAIN
	FLOODWAY
	MUNICIPAL BOUNDARY

Path: N:\LCDOT\080677\PHASE1\GIS\Exhibits\Environmental Resources Inventory Sheets_2B.mxd



Illinois Department of Transportation
201 West Center Court
Schaumburg, IL 60196

ENVIRONMENTAL RESOURCES MAP

NOTE:

1. Wetlands and Unvegetated Waters of the US from Kurylo and Skultety, 2010; Kurylo et al., 2009; Lake County Wetland Inventory, 2002.
2. Wetland ID numbers with an * represent wetlands that extend beyond limits of study (i.e., the entire wetland is not shown).
3. Non-wetland ponds identified by INHS and/or located near the project corridor are labeled. Existing excavated storm water detention facilities are not labeled.
4. OS/LAD = Open Space Lands Acquisition and Development
LAWCON = Land and Water Conservation
OLT = Open Land Trust

Legend

- STUDY LIMITS
- EXISTING ROW
- COMMON NOISE ENVIRONMENT (CNE)
- NOISE RECEPTORS (R#)
- COMMUNITY RESOURCES
- FOREST PRESERVES AND PARKS
- OS/LAD/LAWCON/OLT PROPERTIES
- MILLBURN HISTORIC DISTRICT
- HISTORIC STRUCTURES/RESOURCES
- LIKELY RESIDENTIAL RELOCATION
- MAPPED ADID WETLANDS
- WETLANDS
- UNVEGETATED WATERS
- 100 YEAR FLOODPLAIN
- FLOODWAY
- MUNICIPAL BOUNDARY